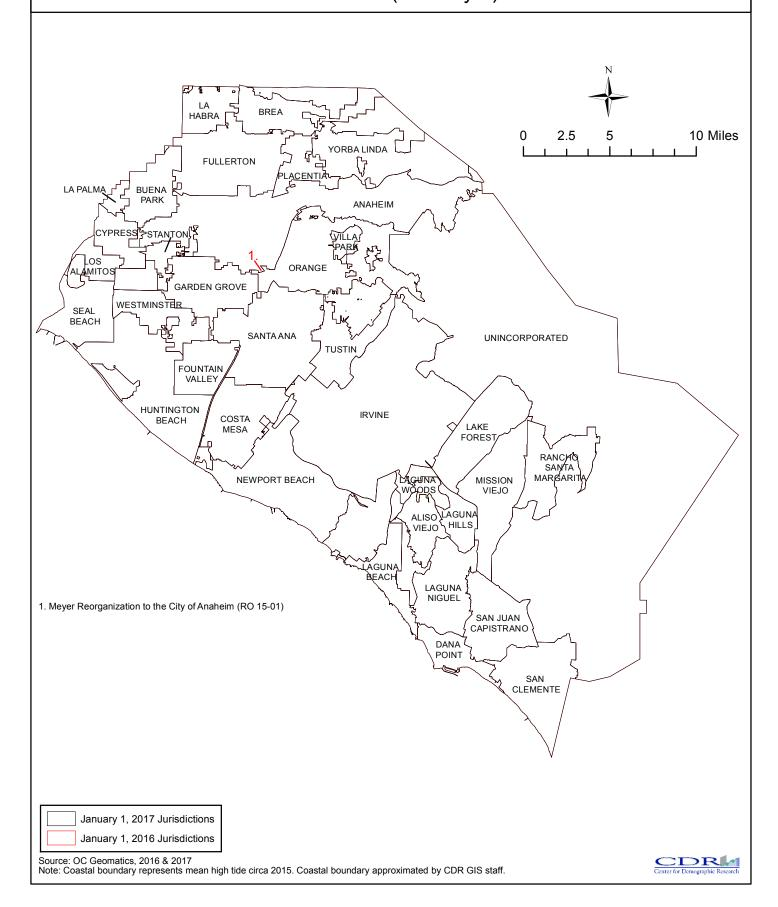
Orange County Boundary and Annexation Report 2016-2017 (January 1)



	Total Area (S	quare Miles)*	Area Change	Annexation
Jurisdiction	January 1, 2016	January 1, 2017	2016-2017**	Reference #
Aliso Viejo	6.921	6.921	0	
Anaheim	50.872	50.872	0	1
Brea	12.221	12.221	0	
Buena Park	10.550	10.550	0	
Costa Mesa	15.849	15.849	0	
Cypress	6.622	6.622	0	
Dana Point	6.602	6.602	0	
Fountain Valley	9.065	9.065	0	
Fullerton	22.447	22.447	0	
Garden Grove	17.924	17.924	0	
Huntington Beach	27.612	27.612	0	
Irvine	65.969	65.969	0	
Laguna Beach	8.932	8.932	0	
Laguna Hills	6.647	6.647	0	
Laguna Niguel	14.787	14.787	0	
Laguna Woods	3.306	3.306	0	
La Habra	7.369	7.369	0	
Lake Forest	16.785	16.785	0	
La Palma	1.804	1.804	0	
Los Alamitos	4.091	4.091	0	
Mission Viejo	18.009	18.009	0	
Newport Beach	25.987	25.987	0	
Orange	25.783	25.783	0	1
Placentia	6.621	6.621	0	
Rancho Santa Margarita	12.935	12.935	0	
San Clemente	18.357	18.357	0	
San Juan Capistrano	14.407	14.407	0	
Santa Ana	27.352	27.352	0	
Seal Beach	11.880	11.880	0	
Stanton	3.105	3.105	0	
Tustin	11.137	11.137	0	
Villa Park	2.078	2.078	0	
Westminster	10.070	10.070	0	
Yorba Linda	19.867	19.867	0	
Unincorporated	275.847	275.847	0	
Orange County	799.811	799.811	0.000	

Source: O.C. Geomatics, 2016 & 2017

Detailed Annexation List:

 Meyer Reorganization to the City of Anaheim (RO 15-01) Effective: 5/16/2016
 From the City of Orange to the City of Anaheim Uninhabited
 0.009 acres (0.00001 sq. miles)

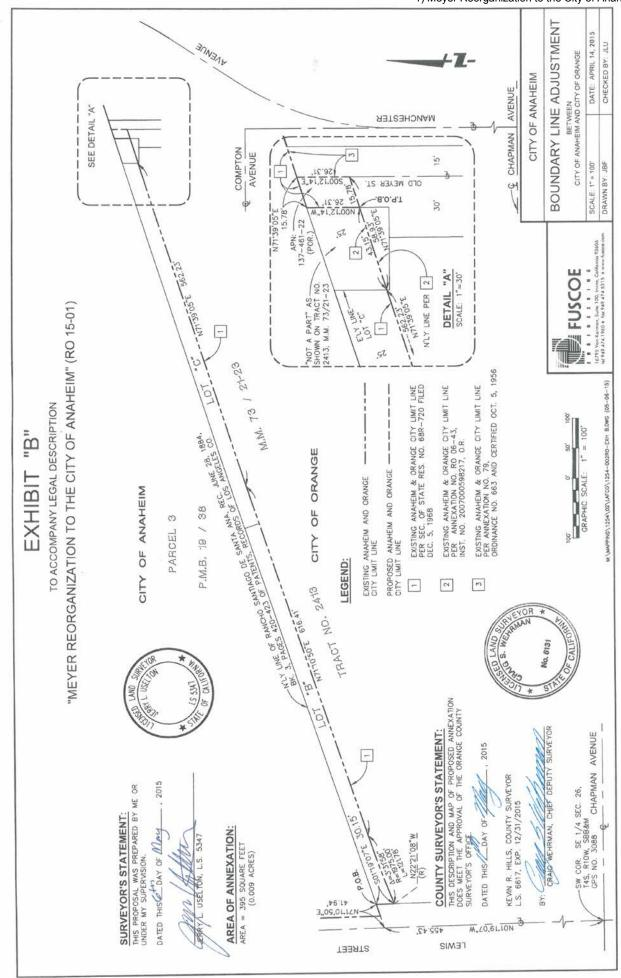
Notes:

Benchmark 2015.

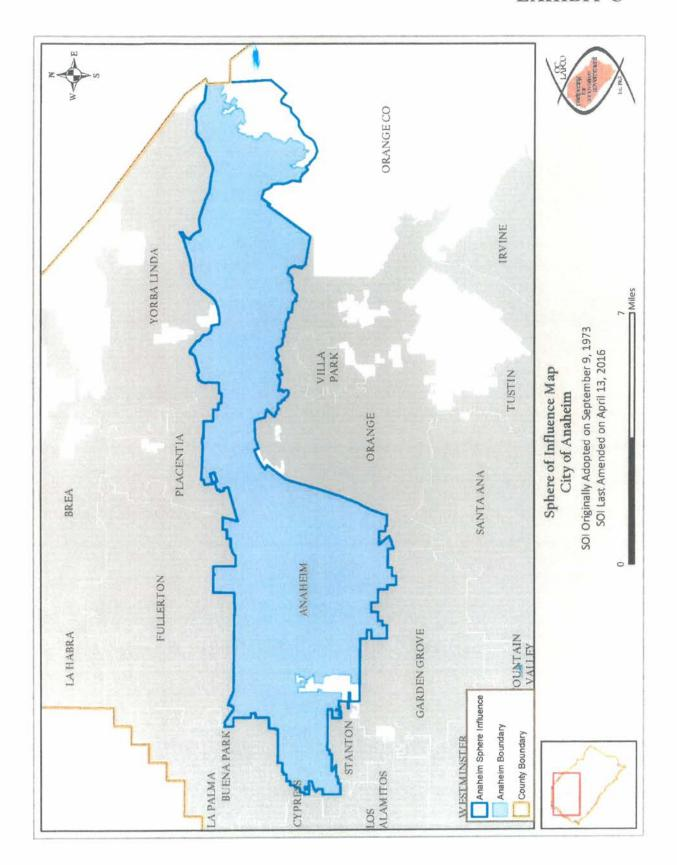
Some jurisdictions' legal boundary extends three miles off the coast. A fixed boundary line at the coast was created in November 2014 based on high-resolution county-wide aerial imagery that was captured on June 19, 2013, to approximate the ocean waterline and to eliminate artificial land area changes to jurisdictions adjacent to the Orange County coast. This coast line does not define any vertical datum such as mean high tide, mean sea level, or mean lower low tide. This reference line was developed through a collaboration of OC Public Works, OC LAFCO, and CDR; it has no legal value; and its purpose is for CDR's use in reporting population density and jurisdictional annexations. For official legal boundaries, contact the County of Orange Surveyor's office http://ocpublicworks.com/survey/

^{*}Area calculated in ArcGIS by CDR.

^{**}Annual area change totals may not match detailed annexation information due to rounding.



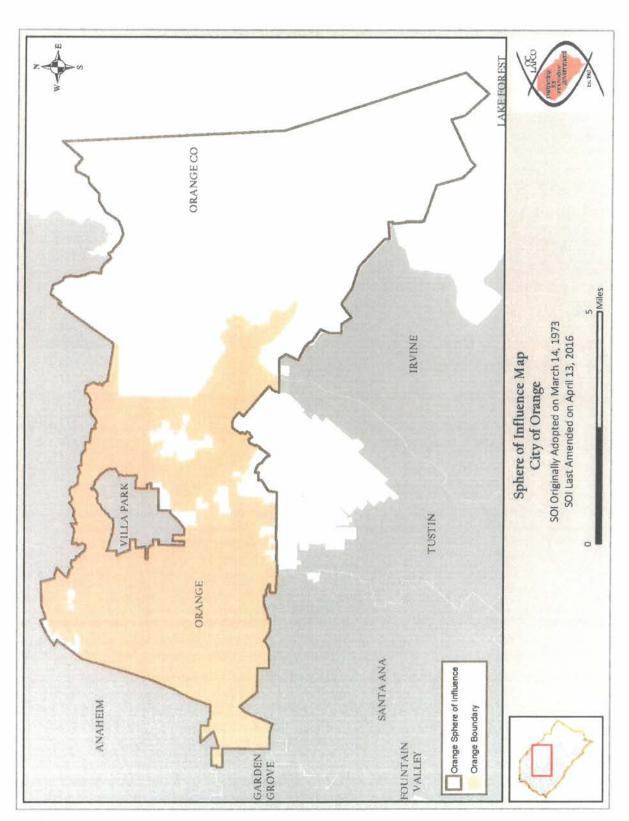




10.54

EXHIBIT C

EXHIBIT A



Resolution RO 15-01

EXHIBIT B

